OWNER'S CERTIFICATE

STATE OF TEXAS COUNTY OF DALLAS

BEING all that certain lot, tract or parcel of land situated in the A. Bledsoe Survey, Abstract No. 157, Dallas County, Texas and being part of a called 2.006 acre tract of land described in deed conveyed to Carroll E. Sherman, recorded in Volume 3103, Page 104, Deed Records, Dallas County, Texas, also being the same property described in deed conveyed to John Charles Allen, recorded in Volume 97152, Page 4140, Dedd Records, Dallas County, Texas, described as follows:

BEGINNING at a 60-D nail found for the southwest corner of said Allen tract, the northwest corner of a tract of land conveyed to David M. Rubenstein and Shirley M. Rubenstein by deed recorded in Volume 2002004, Page 10440, Deed Records, Dallas County, Texas, being in the east line of a tract of land conveyed to Ben Goldfarb and Setereh Lahoti by deed recorded in Volume 2000112, Page 2700, Deed Records, Dallas County, Texas and being near the centerline of Lake Forest Drive, from which a 1/2-inch iron rod found for witness bears East, 0.55 feet and a 1-inch iron pipe found for witness bears North 89 degrees 39 minutes 11 seconds East, 14.87 feet;

THENCE along the west line of said Allen tract, the centerline of a 30-foot-wide Private Roadway Easement recorded in Volume 69123, Page 1107, Deed Records, Dallas County, Texas along the centerline of said Lake Forest Drive, the following course and distances:

North 00 degrees 28 minutes 59 seconds West, a distance of 105.90 feet to a PK nail found for a corner, from which a 60-D nail found for witness bears North 05 degrees 29 minutes 40 seconds East, a distance of 0.64 feet:

North 09 degrees 09 minutes 48 seconds East, a distance of 149.17 feet to an "x" found in concrete for the northwest corner of said Allen tract, said point being the Southwest corner of a tract of land conveyed to Hazel R. Hodge and Milton L. Morris by deed dated January 30, 1998, said point also being in a creek, an "x" found for witness bears North 34 degrees 02 minutes 33 seconds East, a distance of 7.44 feet and an "x" found for witness bears North 75 degrees 28 minutes 57 seconds East, a distance of 9.34 feet;

THENCE along the North line of said Allen tract along said creek, the following course and distances: North 68 degrees 10 minutes 00 seconds East, a distance of 100.00 feet to a point for a corner; North 84 degrees 10 minutes 00 seconds East, a distance of 70.00 feet to a point for a corner; North 63 degrees 00 minutes 00 seconds East, a distance of 128.70 feet to a 1/2-inch iron rod found for a corner, said corner being the northeast coner of said Allen tract, said corner also being the northwest corner of a tract of land conveyed to Town of Addison by deed recorded in. Volume 88181, Page 1984, Deed Records, Dallas County, Texas;

THENCE South (Directional Control) along the east line of said Allen tract, a distance of 355.90 feet to a 1/2-inch iron rod set for the southeast corner of same, the northeast corner of the aforementioned Rubenstein tract and said point also being in the west line of a tract of land conveyed to Donald R. Loewen by deed recorded in Volume 72034, Page 174, Deed Records, Dallas County, Texas, from which a 5/8—inch iron rod found for witness bears South, a distance of 14.87 feet, same being the southwest corner of the Loewen tract:

THENCE West, along the south line of said Allen tract, a distance of 300.00 feet to the POINT OF BEGINNING, containing 87,374 square feet, or 2.006 acres of land, more or less.

STATE OF TEXAS COUNTY OF DALLAS

OWNER'S DEDICATION

NOW, THEREFORE, KNOW ALL MEN BY THESE PRESENTS:

That RICHARD LANE DEVELOPMENT CORPORATION ("Owner") does hereby adopt this plat designating the hereinabove property as Lake Forest Addition, an addition to the Town of Addison, Texas, and, subject to the conditions, restrictions and reservations stated hereinafter, owner dedicates to the public use forever the streets and alleys shown thereon.

The easements shown on this plat are hereby reserved for the purposes as indicated, including, but not limited to, the installation and maintenance of water, sanitary sewer, storm sewer, drainage, electric, telephone, gas and cable television. Owner shall have the right to use these easements, provided, however, that it does not unreasonably interfere or impede with the provision of the services to others. Said utility easements are hereby being reserved by mutual use and accommodation of all public utilities using or desiring to use the same. An express easement of ingress and egress is hereby expressly granted on, over and across all such easements for the benefit of the provider of services for which easements are granted.

Any drainage and floodway easement shown hereon is hereby dedicated to the public's use forever, but including the following covenants with regards to maintenance responsibilities. The existing channels or creeks traversing the drainage and floodway easement will remain as an open channel, unless required to be enclosed by ordinance, at all times and shall be maintained by the individual owners of the lot or lots that are traversed by or adjacent to the drainage and floodway easement. The town will not be responsible for the maintenance and operation of said creek or creeks or for any damage or injury of private property or person that results from the flow of water along said creek, or for the control of erosion. No obstruction to the natural flow of water runoff shall be permitted by construction of any type building, fence or any other structure within the drainage and floodway easement. Provided, however, it is understood that in the event it becomes necessary for the town to channelize or consider erecting any type of drainage structure in order to improve the storm drainage, then in such event, the town shall have the right, but not the obligation, to enter upon the drainage and floodway easement at any point, or points, with all rights of ingress and egress to investigate, survey, erect, construct or maintain any drainage facility deemed necessary by the town for maintenance or efficiency of its respective system or service.

Water main and sanitary sewer easements shall also include additional area of working space for construction and maintenance of the systems. Additional easement area is also conveyed for installation and maintenance of manholes, cleanouts, fire hydrants, water service and sewer services from the main to curb or pavement line, and the descriptions of such additional easements herein granted shall be determined by their locations as installed.

This plat is approved subject to all platting ordinances, rules, regulations and resolutions of the Town of Addison, Texas.

By: Richard Lane Development Corporation

Richard Lane

STATE OF TEXAS COUNTY OF DALLAS

BEFORE ME, the undersigned, a Notary Public in and for the State of Texas, on this day personally appeared Richard Lane, known to me to be the person and officer whose name is subcribed to the foregoing instrument, and acknowledged to me that he executed the same for the purposes and consideration therein expressed.

GIVEN UNDER MY HAND SEAL OF OFFICE this the _____ of _____, 2006.

My commission expires:

Notary Public, State of Texas

STATE OF TEXAS

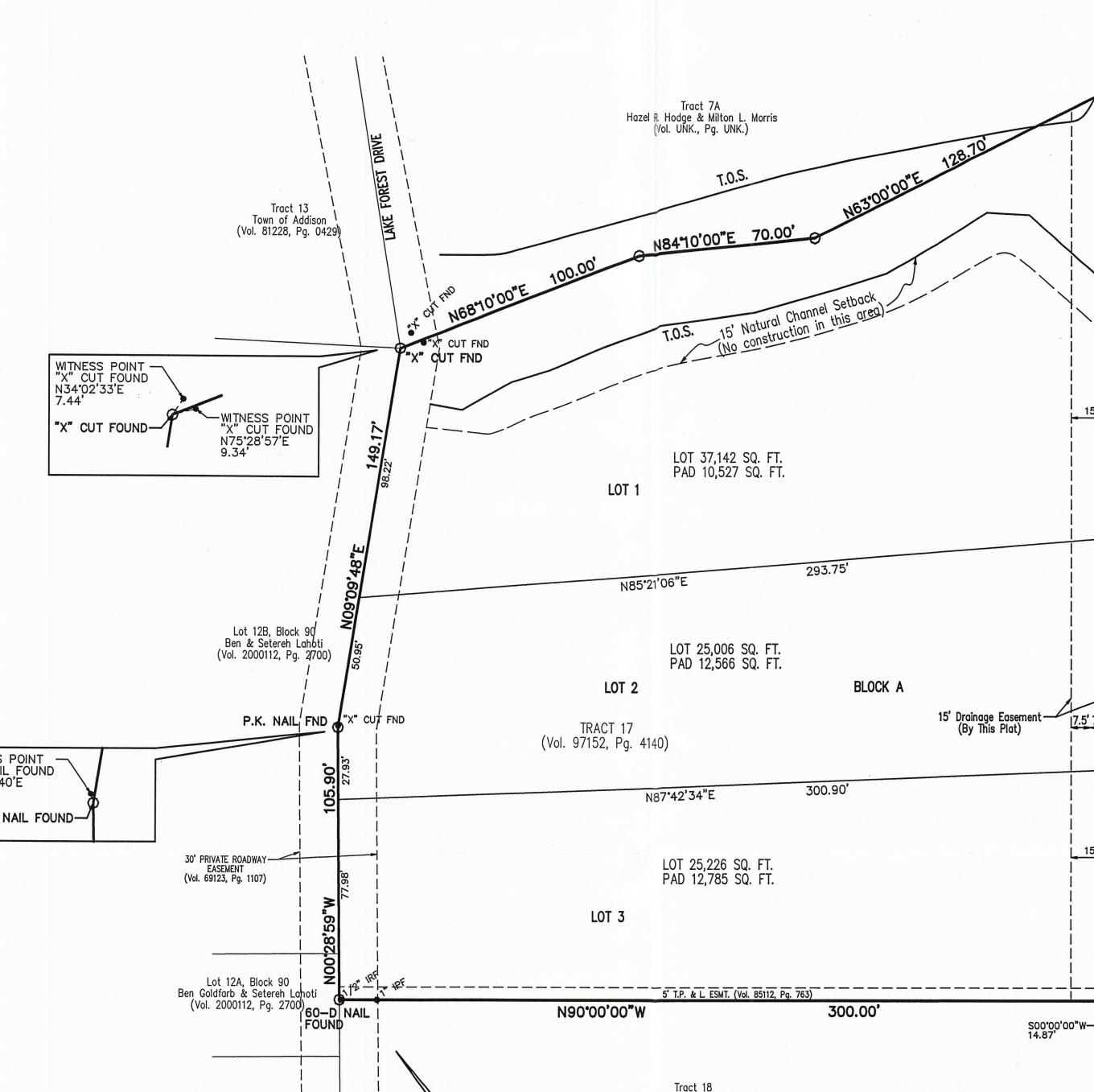
COUNTY OF COLLIN

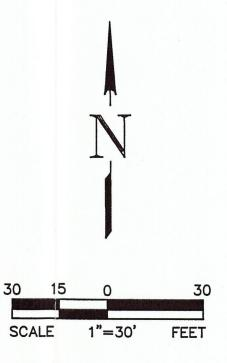
My commission expires:

and consideration therein expressed.

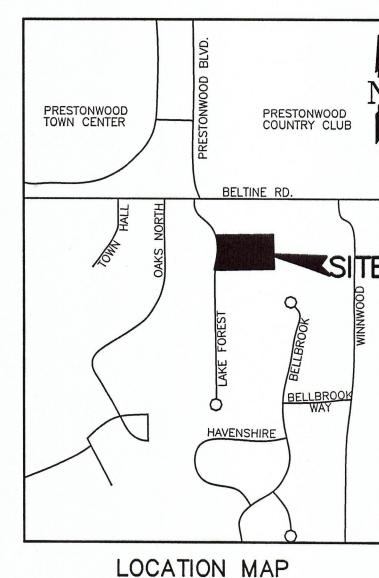
BENCH MARKS

R.R. SPIKE IN 18" PECAN N. SIDE OF BELTLINE RD. STA 52+48 ~ 54" WATER ~ E. OF INWOOD RD. NEAR LAKE FOREST RD. ELEV=568.34





(Vol. 88181, Pg. 1984)



MAPSCO - 15A

GENERAL NOTE:

1. Selling a portion of this property by metes and bounds, except as shown on an approved, filed and accepted conveyance plat, final plat or replat is a violation of City Ordinance and State Law, as is subject to fines and withholding of utilities and building permits.

2. No lot—to—lot drainage allowed except in drainage easements. 3. The property lies within Zone X according to the F.E.M.A. Flood Insurance Rate Map Community Panel No. 48113C-0180-J (8/23/01) Zone "X" 500-yr. dated 8-23-01 and 48113C-0185-C (8/23/01).

BEARING SOURCE:

THE WEST LINE OF A TRACT OF LAND CONVEYED TO THE TOWN OF ADDISON BY DEED (VOL. 88181, PG. 1984, D.R.D.C.T.).

LEGEND	
	Boundary Line
	 Ex. Easement Line
	- Proposed Easement Lin
	— Proposed Lot Line
	 Existing Property Line
IRF	Iron Rod Found
IPF	Iron Pipe Found
'X' CUT FND	'X' Cut Found
Cont. Mon.	Control Monument
0	Property Corner
•	Witness Point

FINAL PLAT

LAKE FOREST ADDITION LOTS 1-3, BLOCK A

2.006 Acres ~ 3 Residential Lots OUT OF THE

A. BLEDSOE SURVEY, ABSTRACT NO. 157 TOWN OF ADDISON, DALLAS COUNTY, TEXAS

SCALE: 1"=30'

OWNER

Attn. Richard Lane

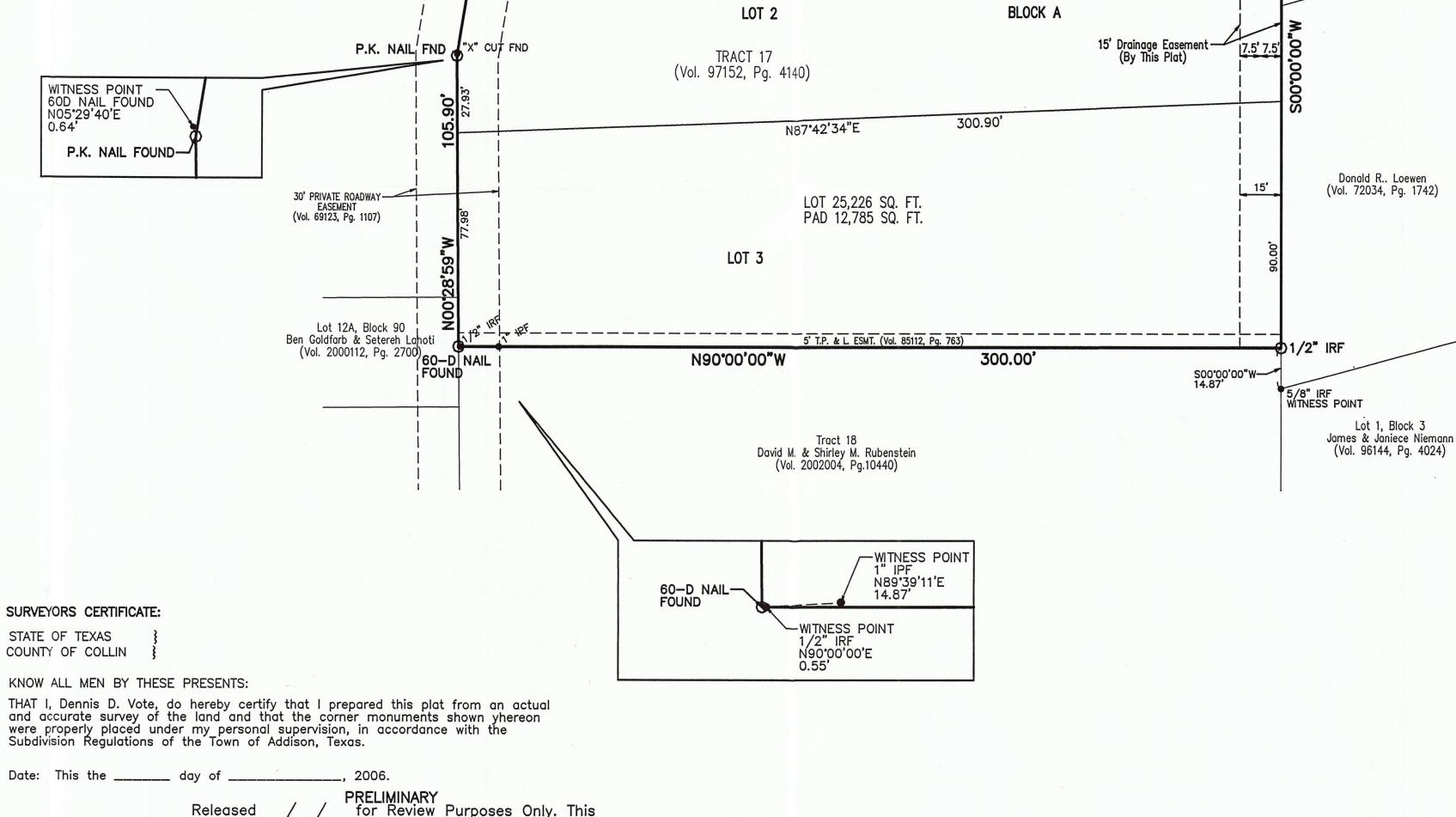
2011 N. Collins, Suite 601

Richardson, Texas 75080 972-238-7277 ext. 29 Fax 972-238-7794

DATE: DECEMBER 2005

SURVEYOR RICHARD LANE DEVELOPMENT CORPORATION VOTEX SURVEYING COMPANY 4548 TUSCANY DRIVE PLANO, TEXAS 75093-7042 972-964-0858 FAX 972-964-3604

ENGINEER MACATEE ENGINEERING CONTACT: DAYTON MACATEE 6440 N. CENTRAL EXPWY, #414 DALLAS, TEXAS 75206 214-373-1180



Document shall not be recorded for any purpose

Votex Surveying Company (972)-964-0858

BEFORE ME, the undersigned, a Notary Public in and for said County and State, on this day personally appeared Dennis D. Vote, known to me to be the person whose name is subscribed

GIVEN UNDER MY HAND SEAL OF OFFICE this the _____ of _____. 2006.

to the foregoing instrument, and acknowledged to me that he executed the same for the purposes

DENNIS D. VOTE, Registered Professional Land Surveyor, #4813

Notary Public, State of Texas